Геат	#

STOP#

NATIVE PLANTS AND FORESTRY

NATIVE PLANTS AND FORESTRY	Do NOT change
1) Emerald ash borer has been found in Manitoba. Briefly describe two (2) different negative impacts emerald ash borer could have have in Manitoba. (2 pts – 1 pt each)	F - A
	5
2) Emerald ash borer is threatening Winnipeg's urban forest. List three (3) different emerald as borer management options that could be used to slow the spread of this pest in the city. (1.5 pts 0.5 pt each)	
3) Invasive forest pests can be introduced through wood packing material. Name one (1) other way invasive forest pests can be moved to new areas. (0.5 pt)	
4) Briefly describe how emerald ash borers kill ash trees. (1 pt)	

Table required?	No
•	No
Supervisor required?	INO
Local feature required?	
Description of local	
feature	
Hands on question?	
List of equipment,	
props, and/or samples	
Difficulty of question	Medium
Answer to question	1) Ecological/Loss of biodiversity - invasive forest pests often don't face normal predation or their hosts lack natural defences. In vulnerable habitats, tree species may be nearly completely removed from the ecosystem (1 pt) Economic/social consequences - protection and monitoring costs, control costs, remediation costs, loss of livelyhood due to quarantines and regulatory action (1 pt) 2) Quarantines, tree removal, treatment with insecticides (1.5 pts - 0.5 pt each) 3) Any 1 of the following: Firewood, nursery stock, raw and untreated ash products (0.5 pt) 4) The larvae feed in the nutrient conducting vessels of trees under the bark (0.5 pt) eventually disrupting the flow of nutrients in affected trees (0.5 pt)
Reference to student	1) Alien Forest Pests, p 10, 11, 12
material	2) Emerald Ash Borer, p 7, 8
	3) Don't Move Firewood - Provincial
Dinastiana for maintin	4) Emerald Ash Borer, p 4
Directions for printing	
and laminating	
Equipment supplied by Discipline	
Direction for stop set-up	
Directions for attendant	

1) Your study material talks about an area on the east side of Lake Winnipeg called

Геат	#

Do NOT

change F - B

STOP#

NATIVE PLANTS AND FORESTRY

Pimachiowin Aki, which translates as the "Land that Gives Life". This area is managed based on TEK. "Passed down from generation to generation over millennia, the cultural tradition of Ji-ganawendamang Gidakiiminaan, (Keeping the Land) guides actions and decisions that ensure the long term health and sustainability of nature and of the communities within Pimachiowin Aki." a) What does the acronym TEK stand for? (1 pt) b) What is a method generally used to transfer or pass along TEK? (1 pt) 2) Resources in the boreal forest are highly dispersed, with highly favoured resources often found in specific and small patches. Akiiwi-gikendamowining, the land-based knowledge of Anishinaabeg, is especially important in locating these patches. With a majority of First Nations communities located in the Boreal forest, TEK will need to adapt to assist in locating of these patches. How is it estimated that vegetation, and the ability to locate vegetation, be impacted by climate change? (1 pt) 3) Wildfire is a key driver of change and continuity in the boreal forest, affecting the availability of preferred plant and animal resources. The location of trapping and hunting sites shifts over time in response to the movement of animals and changes in habitat associated with ecological succession. a) How will climate change affect the frequency of wildfire? (1 pt)

,	ges in wildlire imp	act availability o	of preferred plant	and anim
resources? (1 pt)				

Table required?	No
Supervisor required?	No
Local feature required?	
Description of local	
feature	
Hands on question?	
List of equipment,	
props, and/or samples	
Difficulty of question	Medium
Answer to question	1a) Traditional Ecological Knowledge (1 pt)
	1b) Passed on orally, and/or through story telling/legend, music/song,
	drawings (1 pt)
	2) Changes in ecological relationships, leading to the loss of cold climate
	species, especially near the southern limit of their ranges. Some resources
	will not be available. Some will be harder to find. Some will "move" north. (1
	pt)
	3a) As the climate becomes warmer and drier, Manitoba's forests will become
	more vulnerable to fire. There will be an increase in the number and intensity
	of wildfires. (1 pt)
	3b) Some plants and animals will be come more available, others will decrease. (1 pt)
	decrease. (1 pt)
Reference to student	1a) Training
material	1b) Training; Pimachiowin Aki, p 20, 27, 44, 45
	2) Pimachiowin Aki, p 21; Climate Change Connection, p 2-3
	3a)-3b) Pimachiowin Aki, p 26; Climate Change Connection, p 2-3
Directions for printing	
and laminating	
Equipment supplied by	
Discipline	
Direction for stop set-up	
Directions for attendant	

T	eam	#	

STOP#

NATIVE PLANTS AND FORESTRY This question requires materials provided at the stop and features found at the stop	
1) Determine the age of the tree sample labelled F-D. (1 pt)	
F-D years	5
2) Using the Field Guide to the Native Trees of Manitoba or your own general knowledge, identify the tree samples labelled F-A and F-B to species. (2 pts - 1 pt each)	
F-A	
F-B	
3) Using the Suunto clinometer and diameter tape, measure the tree labelled F-C. (2 pts - 1 pt each)	
Diameter cm	
Height m	

Table required?	Yes
Supervisor required?	Yes
Local feature required?	This question requires features found at the stop
Description of local	2 different tree species for ID, if possible
feature	Tree for diameter and height measurement
Hands on question?	This question requires materials provided at the stop
List of equipment,	Suunto clinometer
props, and/or samples	diameter tape
	Field Guide to Native Trees of Manitoba
	flagging tape; perm marker; pig-tail pin; 50m measuring tape
	trees and/or branch and twig samples to identify labelled F-A, F-B
	tree to measure labelled F- C
	tree cookie labelled F-D
Difficulty of question	Difficult
Answer to question	Regional host responsible to provide TBD answers for 2) and 3) to Envirothon
	Coordinator for test marking purposes.
	1) TBD* (1 pt)
	2) TBD (full common or Latin name required) (2 pts - 1 pt each)
	3) TBD* (2 pts - 1 pt each measurement)
	*Partial marks: a marking range will be developed once TBDs are determined
Reference to student	1), 2), 3) Regional Training (Equipment Usage and Dichot. keys)
material	1), 2), 5) regional framing (Equipment coage and Bienott nego)
Directions for printing	
and laminating	
Equipment supplied by	10 identical tree cookies, two for each Region
Discipline	
Direction for stop set-up	HOST must collect 2-3 samples of one conifer and one winter hardwood IN
	SPRING before leaf out and stored in fridge until event for ID.
	Use live trees at stop if possible for ID and measurements.
	Set up the exact spot at which teams to measure tree height: mark the distance
	to target tree on flagging tape tape tied to pigtail pin inserted in ground so that
	students can use the correct equipment scale.
	Ensure extra clinometers and d-tapes on hand in case they "walk away".
	Have extra labelled branch samples of all material available in case of damage or overuse.
Directions for attendant	Monitor samples and replace with extra samples as needed, making sure
Directions for attendant	labelling is correct.
	Make sure clinometer and diameter tape don't leave stop.
	make sure emiliances and diameter tape don't leave stop.

2018 Manitoba Envirothon (name of Region) Regional Field Test

STOP#

Do NOT NATIVE PLANTS AND FORESTRY change F - D1) Name two (2) control measures for Dutch elm disease. (1 pt -0.5 pt each) 2) What is the common name for Manitoba's provincial tree? (1 pt) 3) Urban and rural trees grow under different conditions, which results in different amounts of carbon being sequestered a) True/False: Indicate whether the statement is true (T) or false (F) by circling the appropriate answer. (0.5 pt) T The average urban tree in Canada sequesters more carbon over an 80-year period than an average rural tree. b) Explain what causes this difference. (0.5 pt) 4) State two (2) benefits of urban forests. (1 pt) 5) Describe two (2) threats or challenges to urban trees and forests. (1 pt - 0.5 pt each)

Table required?	No
Supervisor required?	No
Local feature required?	
Description of local	
feature	
Hands on question?	
List of equipment,	
props, and/or samples	
Difficulty of question	Medium
Answer to question	1) Any 2 of the following: removal of diseased and hazardous elms, basal application of pesticides, regular pruning of dead brances, fungicide injections (1 pt - 0.5 pt each) 2) White Spruce (1 pt) 3a) F (0.5 pt) 3b) In the urban environment, it is assumed that the annual litter fall from the tree is removed, so no carbon is added to the soil. (0.5 pt) 4) Any 2 of the following: protection from climatic conditions (heat, cold, or wind), decrease energy costs associated with heaiting and cooling, reduce runoff in urban areas, remove dust particles and pollutants from the air, beautify neighbourhoods and parks, provide habitat for animals and birds, provide outdoor recreation and learning opportunities. (1 pt - 0.5 pt each) 5) Any 2 of the following: compacted soils, lack of nutrients, street salts, air and water pollution, vandalism native forest pests and diseases, invasive forest pests and diseases. (1 pt - 0.5 pt each)
Reference to student	1) Five-Year Report on the Status of Forestry, p 38-39
material	2) Manitoba Fact Sheet
	3) What Trees can do to reduce atmospheric CO2, p 8
	4) Urban Forestry in Manitoba
	5) Urban Forestry in Manitoba
Directions for printing	
and laminating	
Equipment supplied by Discipline	
Direction for stop set-up	
Directions for attendant	

Team #

STOP#

SOILS AND LAND USEThis question requires materials provided at the stop

Do NOT change S - A1) Examine the sample of rock labelled S-F. a) What type of parent material is it? (0.5 pt) b) Circle the two (2) regions in Manitoba where this type of parent material is dominant. (1 pt - 0.5 pt each)**Hudson Bay Lowlands Boreal Forest** Canadian Shield Interlake **Turtle Mountains** c) What is the specific mineral constituent of this parent material that reacts with dilute hydrochloric acid (HCl)? (0.5 pt) d) What two (2) geological processes were responsible for the distribution of this mineral constituent throughout much of Manitoba? (1 pt -0.5 pt each) 2) Examine the sample of soil labelled S-G. a) Use the dilute HCl provided to test the sample of soil. Is the result positive (reaction observed) or negative (no reaction)? (0.5 pt) b) What is the gas generated by a positive HCl test of a soil sample? (0.5 pt)

c) From what soil horizon was this soil sample most likely taken: A, B or C? (0.5 p			
/	cle which of the following symbols is used in soil classification to indicate the ce of the mineral named in 1c)? (0.5 pt)		
	m		
	g		
	k		
	j		
	e		

Table required?	Yes
Supervisor required?	Yes
Local feature required?	
Description of local	
feature	
Hands on question?	This question requires materials provided at the stop
List of equipment,	sample of limestone labelled S-F
props, and/or samples	sample of soil labelled S-G
	two bottles of dilute HCl
	safety goggles
	MSDS sheets
	disposable gloves
	paper towels/water
Difficulty of question	Difficult
Answer to question	1a) limestone (0.5 pt)
_	1b) both of the following: the Hudson Bay lowlands (0.5 pt), the Interlake
	(0.5 pt)
	1c) calcium carbonate or CaCO3 (0.5 pt)
	1d) breaking or weathering of rock (0.5 pt) and movement of the rock by
	glaciers (0.5 pt)
	2a) positive (0.5 pt)
	2b) carbon dioxide or CO2 (0.5 pt)
	2c) C (0.5 pt)
	2d) k (0.5 pt)
Reference to student	1) Soil Management Guide Chapter 1 p5-17
material	2) Soil Management Guide Chapter 1 p6-7, 19-20
Directions for printing	
and laminating	
Equipment supplied by	Sample of parent material S-F and sample of soil S-G.
Discipline	
Direction for stop set-up	Place the two sets of props such that two teams can have access to them.
Directions for attendant	Ensure that each set of props is returned to its proper location on the table prior
	to the arrival of the next team(s).
	Tell students to put on safety goggles and gloves before using HCl.
	Ensure that bottles of dilute hydrochloric acid are sealed between uses.
	Read MSDS sheet and be familiar with safety protocols.

Team #

STOP#

SOILS AND LAND USE	Do NOT change
1) What is the relationship between soil organic matter and carbon? (1 pt)	S - B
	5
2) Climate change is related, in part, to loss of soil carbon sinks.	
a) Describe briefly what a SOIL CARBON SINK is. (1 pt)	
b) Name the type of organism that takes carbon out of the atmosphere a it into soil. (1 pt)	and puts
3) Which soil horizon of a grassland soil (e.g. Eluviated Black Chernozem) is a significant carbon sink? Circle the best response. (0.5pt)	the most
a) Ah - topsoil or surface horizon	
b) Ae - near surface horizon	
c) Bm - mid- to lower-solum	
d) Ck - parent geological material	
4) Which soil horizon of an organic soil (e.g. Terric Fibrisol) is the most significant Circle the best response. (0.5pt)	icant carbon sink?
a) Om - mesic surface horizon	
b) Of - fibric subsurface horizon	
c) C - parent geological material	

5) The 1	erm SOD BUSTER describes pioneers who developed much of the V	Vestern Canadian
Prairies	to grow crops. This name originates from how they had to break up	the thatch of the
grasslar	d and work the soil for a seedbed to grow food crops. In modern time	es with the concern
_	imate change, why would someone want to consider these people to	
	RS instead? (1 pt)	
	· •	
-		

Table required?	No
Supervisor required?	No
Local feature required?	
Description of local	
feature	
Hands on question?	
List of equipment,	
props, and/or samples	
Difficulty of question	Medium
Answer to question	1) carbon is in organic matter OR organic matter is made up of carbon OR organic matter releases carbon dioxide (or methane, a carbon compound) when it decays (1 pt) 2a) the removal of carbon dioxide from the atmosphere into the soil OR the storage of carbon/organic matter in the soil OR photosynthesis storing
	carbon/organic matter in plant tissues in the soil (roots) (1 pt) 2b) plant OR primary producer (1 pt)
	3) a (0.5 pt)
	4) a) OR b) (0.5 pt)
	5) opening up the soil (or tilling it) has released some of the carbon out of the soil (it has taken carbon out of storage and put it into the atmosphere) (1 pt)
Reference to student material	1) Soils and Land Use Document: Climate Change and Agriculture p 48; Reducing Agricultural Emissions - Soils As Sinks for Carbon p 52 2) Soils and Land Use Document: Reducing Agricultural Emissions - Soils As Sinks for Carbon p 52; Soil Forming Factors p 10 3) - 4) Soils and Land Use Document: What is Soil? - The Soil Profile p 6-7 and Soil Components p 12 -13 5) Soils and Land Use Document: Reducing Agricultural Emissions - Soils As Sinks for Carbon - p 52
Directions for printing	
and laminating	
Equipment supplied by	
Discipline	
Direction for stop set-up	
Directions for attendant	

Team #

STOP#

SOILS AND LAND USE This question requires materials provided at the stop	Do NOT change
1) Using the soil textural triangle labeled S-B, determine the texture of the soil labeled S-A. (1 pt)	S - C
	5
2) Using the table describing Agricultural Capability classes (labelled S-C) answer the follow questions based on the soil labeled S-A.	ing
a) If the water table where this soil was collected was very high, what class and subclewould best describe the soil agriculture capability? Circle the best response. (0.5 pts)	ass
i) 2T	
ii) 3W	
iii) 4E	
iv) 4PD	
v) 6W	
b) Alternatively, if this soil was very susceptible to wind erosion, what class and subc would best describe the soil agriculture capability? Circle the best response. (0.5 pts)	lass
i) 2T	
ii) 3W	
iii) 4E	
iv) 4PD	
v) 6W	
3) What three (3) classes of land are commonly used for cultivated annual crop production? ($pts-0.5\ pt\ each$)	1.5

4) What soil class would describe an active sand dune? (1 pt)	

- 5) What soil survey scale is more accurate for land use planning purposes? Circle the best response. (0.5 pt)
 - a) 1:20,000 scale
 - b)1:125,000 scale

Table required?	Yes
Supervisor required?	Yes
Local feature required?	
Description of local	
feature	
Hands on question?	This question requires materials provided at the stop
List of equipment,	Sample of very coarse sand labeled S-A
props, and/or samples	Textural triangle labeled S-B (from regional kits)
	Ag Capability table labeled S-C (S_ag capability_C_LAMINATE)
Difficulty of question	Easy
Answer to question	1) sand (1 pt)
	2a) 3W or 6W (0.5 pt)
	2b) 4E (0.5 pt)
	3) Classes 1,2 & 3 (1.5 pt - 0.5 pt each)
	4) Class 7 (1 pt)
	5) scale of 1:20,000 (0.5 pt)
Reference to student	1) Manitoba Soil Management Guide, p12
material	2)-3) Manitoba Soil Management Guide, p 31-33
	4)-5 Manitoba Soil Management Guide, p 27-28
Directions for printing	Print and laminate 3 copies per Regional of
and laminating	S_ag capability_C_LAMINATE.
Equipment supplied by	Soil sample labeled S-A
Discipline	
Direction for stop set-up	
Directions for attendant	

Do NOT

change S - D

STOP#

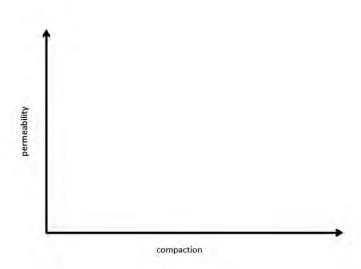
SOILS AND LAND USE

1) Fill in the blank: Complete the sentences with the most appropriate words.

a) Soil compaction brings _____ closer together, and reduces both _____ and water flow. (1 pt - 0.5 pt each)

b) Soil compaction _____ (increases/decreases) porosity and _____ (increases/decreases) bulk density. (1 pt - 0.5 pt each)

2) Using the figure below, draw the relationship between compaction and permeability. (1 pt)



3) List two (2) ways that soil compaction affects soil fertility. (2 pts - 1 pt each)

Table required?	No
Supervisor required?	No
Local feature required?	
Description of local	
feature	
Hands on question?	
List of equipment,	
props, and/or samples	
Difficulty of question	Easy
Answer to question	1a) aggregates or particles; air (1 pt - 0.5 pt each)
	1b) decreases; increases (1 pt - 0.5 pt each)
	2) inverse curved line (1 pt)
	Partial marks: straight line with a negative slope (0.5 pt)
	3) Any 2 of the following: restricts rooting depth, reduces uptake of water and
	nutrients by plants, decreases soil temperature, decreases pore size, increases
	proportion of water-filled pore space at field moisture, decreases rate of
	decomposition of soil organic matter and subsequent nutrient release, increases
	susceptibility of water erosion (2 pts - 1 pt each)
Reference to student	1) Compaction; Soil and Land Use Document, p 32, 35; Soil Management
material	Guide, p109
	2) Compaction; Soil and Land Use Document, p 32, 35
	3) Compaction; Soils and Land Use Document, p 35
Directions for printing	
and laminating	
Equipment supplied by	
Discipline	
Direction for stop set-up	
Directions for attendant	

STOP#

THEME This question requires materials provided at the stop

Do NOT change
T - A

5

- 1) True/False: Indicate whether each statement is true (T) or false (F) by circling the correct answer. (2 pts 0.5 pt each)
 - T F In coming decades climate models project greater warming for Canada's south than Canada's north.
 - T F Across Canada, but especially in the north, temperatures are expected to warm more during winter months than during other seasons.
 - T F Warming of Arctic regions amplifies planetary warming due to a reduction in reflectivity from snow and sea ice.
 - T F Canada's Arctic is expected to get much drier during August in coming decades.
- 2) Which of the following describes the High Carbon scenario used by the Prairie Climate Centre? Circle the best response. (0.5 pt)
 - a) It closely matches our present emissions trend.
 - b) It assumes that humanity will continue to emit more and more greenhouse gases into the atmosphere well into the future.
 - c) It combines data from 12 different climate models.
 - d) It is based on the expected greenhouse gas concentration known as Representative Concentration Pathway 8.5 or RCP8.5.
 - e) All of the above
- 3) Review the handout labelled T-A which shows climate change projections for Churchill, Manitoba.
 - a) Indicate the average number of days per year = -30°C during the baseline period (1981-2010) for the High Carbon Emissions scenario. (1 pt)

b) Indicate the mean projection for average days per year = -30°C for the 2051-2080 period for the High Carbon Emissions scenario. (1pt)

Team #

c) Is annual precipitation in Churchill projected to increase or decrease in the future? (0.5 pt)

Table required?	No
Supervisor required?	No
Local feature required?	
Description of local	
feature	
Hands on question?	This question requires materials provided at the stop
List of equipment,	Churchill Report Card from Prairie Climate Centre, labelled T-A
props, and/or samples	(T_ClimateModelling_A_LAMINATE)
Difficulty of question	Medium
Answer to question	1) F, T, T, F (2 pts - 0.5 pt each)
	2) e (0.5 pt)
	3a) 44.6 days (1 pt)
	3b) 4.0 days (1 pt)
	3c) Increase (0.5 pt)
Reference to student	1) Climate Change in the North, p 76, 78-81
material	2) Climate Change in the North, p 76-77
	3a)-3c) Ability to read and interpret data
Directions for printing	Print and laminate 3 copies per Regional of
and laminating	T_ClimateModelling_A_LAMINATE), both sides, doubled-sided. After
	printing, label T-A at the top of each handout between the Prairie Climate
	Centre logo and the map of the 3 prairie provinces, then laminate.
Equipment supplied by	
Discipline	
Direction for stop set-up	
Directions for attendant	

Геат	#

Do NOT change

STOP#

ודיי		
10	ו ירו	V P.

T - B1) Phenology is an important concept to understand when looking at the impacts of climate change on wildlife. a) Define PHENOLOGY. (1 pt) b) Give an example of why changes in climate are important to the phenology of amphibians. (1 pt) 2) Both Grey Jays and Snowshoe Hares are vulnerable to changes in climate. Choose one (1) of these species. (2 pts - 1 pt each) a) Describe what about the animal's life history makes them vulnerable to climate change. (1 pt) b) Explain how climate change may affect their populations. (1 pt) 3) Winter thaws and rain-on-snow events are likely will become more common with climate change. Explain why these events are a problem for grazing animals (i.e. ungulates). (1 pt)

Table required?	Yes
Supervisor required?	No
Local feature required?	110
Description of local	
feature	
Hands on question?	
List of equipment,	
props, and/or samples	
	Difficult
Difficulty of question Answer to question	Difficult 1a) timing of life cycle events such as breeding and overwintering (1 pt) 1b) The answer should contain the idea that, "Climate change may result in shifts in phenology, especially for species that breed early or late in the season" (0.5 pt); and any 1 of the following (0.5 pt): - a shift to earlier breeding may leave amphibians exposed to fluctuating weather conditions; - a warm spell in late winter followed by a cold storm after breeding can freeze animals; - a deep freeze may penetrate below the ground surface to affect animals emerging in spring, or overwintering hibernacula in winter; - survival of annual recruits may be tied to their size at metamorphosis, which may depend upon when breeding occurs. 2a) Any 1 of the following (1 pt total as indicated) Gray Jays rely on cold temperatures during autumn and winter seasons as they are known to hoard a broad range of perishable food items (0.5 pt) and, while they are not dependent upon a single food source, they do rely heavily upon reliable food-storage conditions (i.e., consistently cold temperatures) (0.5 pt) OR Snowshoe hares are typically killed by predators. Thus, predator avoidance is a critical aspect of snowshoe-hare behavior. (0.5 pt) They use both coloration of their coat (hare pelage) to avoid predators. (0.5 pt) They use both coloration of their coat (hare pelage) to avoid predators. (0.5 pt) 2b) Any 1 of the following matching the species chosen above (1 pt total as indicated)) Gray Jays are showing a reduced reproductive performance (0.5 pt) after warmer winters (0.5 pt), i.e. their populations are decreasing as temperatures get warmer. OR Hares may be particularly vulnerable when their coloration does not match the background-a white hare on a brown background is more visible to predators. With climate change, spring snowmelt is predicted to occur earlier and snow cover lost sooner in areas inhabited by the snowshoe hare. (0.5 pt) Hare pelage change has limited plasticity in the rate of the spring white-to-brown molt, but
	difficult for animals to penetrate with their hooves (1 pt)
Reference to student	1a) Climate Change in the North, p 58
material	1b) Climate Change in the North, p 58
	2a) Climate Change in the North, p 60-61, 62-63

	2b) Climate Change in the North, p 60-61, 62-63
	3) Climate Change in the North, p 41
Directions for printing	
and laminating	
Equipment supplied by	
Discipline	
Direction for stop set-up	
Directions for attendant	

Do NOT

change T - C

2018 Manitoba Envirothon (name of Region) Regional Field Test

STOP#

THEME This question requires materials provided at the stop 1) Permafrost belongs to the Cryosolic soil Order. What is the technical name for the soil process that formed the soil profile in Diagram T-C? (1 pt) 2) What are two (2) signs that permafrost is thawing? (2 pts - 1 pt each) 3) Look at the soil profile of a Cryosolic Peatland labelled T-D, and answer the following questions. a) What regions of Canada contain the most peatlands? (0.5 pt) b) Compared to the amount of carbon in the atmosphere, how much carbon is stored in the global frozen peatlands? Circle the best response. (0.5 pt) i) 1/3 of the amount in the atmosphere ii) 1/2 of the amount in the atmosphere iii) Equal the amount in the atmosphere iv) Twice the amount in the atmosphere 4) What is meant by the term PERMAFROST CARBON FEEDBACK? (1 pt)

Table required?	No	
Supervisor required?	No	
Local feature required?		
Description of local		
feature		
Hands on question?	This question requires materials provided at the stop	
List of equipment,	Photo of cryoturbation soil feature (T Soils C LAMINATE)	
props, and/or samples	Northern Cryosolic Peatland (T_Soils_D_LAMINATE)	
Difficulty of question	Medium	
Answer to question	1) Cryoturbation (1 pt) 2) Any 2 of the following: buildings and roads becoming unstable; trees in the forest falling over and growing crookedly (drunken forest); coastline and shoreline erosion; drying of southern peatlands; increased forest fires in the southern boreal region; measured soil temperatures increasing above the mean annual temperature of OC, or warming of soil; measured decrease of carbon stored in peatlands or increasing carbon release of peatlands (2 pts - 1 pt each) 3a) Boreal and Subarctic regions, or high north, or northern regions (0.5 pt) 3b) iv (0.5 pt) 4) As the permafrost thaws, the soil organic matter of peatlands will release CH4 from saturated conditions, and CO2 from drier conditions (0.5 pt) AND These greenhouse gases will go into the atmosphere, increasing global warming, and will further increase permafrost thawing (0.5 pt)	
Reference to student material	1) Climate Change in the North, p 27 2) Climate Change in the North, p 29-30 3a) Climate Change in the North, p 30-31 3b) Climate Change in the North, p 30 4) Climate Change in the North, p 32	
Directions for printing	Print and laminate 3 copies for each Regional of T_Soils_C_LAMINATE and	
and laminating	T_Soils_D_LAMINATE	
Equipment supplied by		
Discipline		
Direction for stop set-up		
Directions for attendant		

Team #

STOP#

THEME

Do NOT change T - D

1) For an arctic freshwater ecosystem, list two (2) potential impacts from climate change for the following kinds of impacts.

a) Physical impacts (1 pt -0.5 each)

5

b) Biogeochemical impacts (1 pt -0.5 each)

c) Biological impacts (1 pt -0.5 each)

2) Refer to the photos labelled T-B to answer the following questions.

a) Which of the lakes, Lake 1 or Lake 2, would you expect to be more productive? (1 pt)

b) Give two (2) reasons why that lake would be more productive. (1 pt - 0.5 each)

Table required?	Yes
Supervisor required?	No
Local feature required?	
Description of local	
feature	
Hands on question?	Yes
List of equipment,	3 each of photos labelled T-B (T_FreshwaterImpacts_B_LAMINATE)
props, and/or samples	
Difficulty of question	Medium
Answer to question	1a) Any 2 of the following: total loss of some aquatic systems; increased
	drainage and evaporation; increased precipitation; loss of ice cover; increased
	light/photosynthesis; increased UV radiation; heating of water; changes in
	stratification; increased mixing (1 pt - 0.5 pt each)
	1b) Any 2 of the following: increased reaction rates; less gas exchange;
	increased nutrients/organic inputs; reduced oxygen/anoxia; increased CO2 and
	methane production; mobilization of stored carbon/ nutrients; increased
	erosion, decreased pH (1 pt - 0.5 pt each)
	1c) Any 2 of the following: impair cold-adapted organisms; complete food
	web shift; increased species richness; changes in community structure;
	displacement of native fish (1 pt - 0.5 pt each)
	2a) 2 (1 pt)
	2b) Greater light availability; larger photic zone (1 pt - 0.5 pt each)
	Partial marks: 0.5 pt - reduced ice cover
Reference to student	1a) Climate Change in the North, p 34-35
material	1b) Climate Change in the North, p 35-36
	1c) Climate Change in the North, p 36
	2a) Climate Change in the North, p 34
	2b) Climate Change in the North, p 34
Directions for printing	Print and laminate 3 copies for each Regional of
and laminating	T5_FreshwaterImpacts_B_LAMINATE
Equipment supplied by	
Discipline	
Direction for stop set-up	
Directions for attendant	

Team #

STOP#

<u>WATER AND AQUATIC ECOSYSTEMS</u> provided at the stop This question requires materials

Do NOT change A - A

1) All life forms depend on water to survive. Humans need safe water to drink and aquatic organisms need a suitable environment to live in. Water quality monitoring helps to protect water bodies. List two (2) typical monitoring tests researchers use to assess water quality. (1 pt - 0.5 pt each)

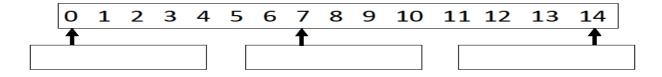
5

2) The two vials labeled A-A and A-B contain water samples that were obtained from different sources. These samples were prepared so that you will be able to determine the pH of the water. Follow the directions below and record the pH of samples A-A and A-B. (1 pt - 0.5 pt each)

Directions: Compare the colour of the water in the vial to the colour on the laminated card provided by holding the vial up against the white background of the card. There is a diagram of how to do this on the back of the card. The number below the colour on the card is the pH value. If the water sample is between 2 colours on the card, state a number half way between (e.g. colour between 4 and 5, record 4.5).

A-A _____

- 3) The pH scale is outlined below
 - a) In the boxes provided below the pH scale, write the following descriptions in the appropriate locations. (1.5 pts 0.5 pt each)



most acidic,

most alkaline

neutral

- b) On the pH scale above, indicate where the 2 water samples that you tested lie along this pH scale. Circle the numerical value and write the sample number (A-A or A-B) above the circle. (1 pt -0.5 pt each)
- 4) Indicate whether the following statement is true (T) or false (F) by circling the correct answer (0.5 pt)
 - T F The water you tested in vial A-B is harmful to fish.

Table required?	Yes	
Supervisor required?	Yes	
Local feature required?		
Description of local		
feature		
Hands on question?	This question requires materials provided at the stop	
List of equipment,	3 sets of 2 vials labeled A-A and A-B containing different colours of water	
props, and/or samples	3 laminated test cards from the pH water quality test kits	
	2 plastic bins to hold the vials and laminated test cards.	
Difficulty of question	Medium	
Answer to question	1) Any 2 of the following: temperature, pH, dissolved oxygen,	
	nitrates/nitrites/nitrogen, total dissolved solids, salinity, turbidity, total	
	coliform bacteria, phosphorus/phosphate. (1 pt - 0.5 pt each)	
	2) A-A: 6; A-B: 10, 10.5 OR 11 (1 pt - 0.5 pt each)	
	3a) left to right: most acidic, neutral, most alkaline (1.5 pts - 0.5 pt each)	
	3b) Values recorded in 2) circled on scale (whether correct for 2) or not) and	
	correct sample ID written above circle (1 pt - 0.5 pt each).	
	4) T (0.5 pt)	
Reference to student	1) Water Quality, p 3-17	
material	2) LiveStream training; ability to follow directions	
	3) Water Quality, p 5	
D:	4) Water Quality, p 6	
Directions for printing		
and laminating		
Equipment supplied by	3 sets of two vials each which contain coloured tap water, labeled A-A and A-	
Discipline	B. The colour is created using food colour. A-A has a colour matching pH 6,	
Discretion for stone and see	A-B has a colour between pH 10-11 inclusive. Place one set of vials labelled A-A and A-B and a laminated pH test card in a	
Direction for stop set-up	1	
	plastic bin at each end of the table so that 2 teams can work at the same time. Keep the third set of vials as backup.	
Directions for attendant	No special precautions are needed to handle the vials. They contain tap water	
Directions for attenualit	and food colouring.	
	Make sure 2 vials labelled A-A and A-B and a laminated test card are in each	
	plastic bin before the next set of teams arrive.	
	In case of accidental loss of sample, a spare set of vials has been provided.	
	in the of accidental loss of sample, a spare set of this has seen provided.	

T	eam	#

STOP#

<u>WATER AND AQUATIC</u> ECOSYSTEMS This question requires materials provided at the stop

Do NOT change A - B

1) Using the ruler provided, measure the fork length of the fish labeled A-E and A-F to the nearest centimeter. Reminder: fork length is the distance from the tip of the snout to the fork in the tail. (1 pt - 0.5 pt each)

5

A-E		
A-F		

2) Sometimes it's not possible to weigh a fish when sampling. Instead, researchers can estimate the weight of a fish by comparing its length to lengths and weights of other fish of the same species. Using graph A-G, estimate the weights of the fish labeled A-E and A-F in grams (make sure you use the appropriate line on the graph for each fish). (1 pt - 0.5 pt each)

A-E _____ A-F _____

- 3) By using length and weight information, researchers can calculate a parameter called "condition factor" to determine how healthy a fish is. A skinny (unhealthy) fish will have a condition factor less than 0.8, while a healthy fish will have a condition factor around 1 or higher.
 - a) Look at the equation and example below which shows how to calculate the condition factor. Using length and weight information determined above, calculate the condition factors for fishes A-E and A-F according to the equation below. (2 pts 1 pt each)

Equation: condition factor = (weight in grams \div (length in cm)³) x 100

Example:length = 30 cm, weight = 300 g
condition factor =
$$(300 \text{ g} \div (30)^3) \text{ x } 100$$

= $(300 \text{ g} \div 27000) \text{ x } 100$
= $0.0111 \text{ x } 100$
= 1.11

Condition factor of fish A-E:_____

Condition factor of fish A-F:_____

b) Based on the condition factors, which fish is healthier (A- E or A- F)? Circle the best answer (1 pt)

2018 Manitoba Envirothon (name of Region) Regional Field Test

 $\mathbf{A} - \mathbf{E}$

A - F

Table required?	Yes	
Supervisor required?	Yes	
Local feature required?		
Description of local		
feature		
Hands on question?	This question requires materials provided at the stop	
List of equipment,	3 copies of laminated page showing fish A-E/A-F (A_fish	
props, and/or samples	sampling_EF_LAMINATE.pdf)	
	3 30-cm rulers (make sure they have cm increments)	
	3 laminated graphs A-G (A_fish sampling_G_LAMINATE.pdf)	
Difficulty of question	Difficult	
Answer to question	1) A-E: TBD, A-F: TBD (1 pt - 0.5 pt each)	
	2) A-E: TBD, A-F: TBD (1 pt - 0.5 pt each)	
	3a) A-E: TBD, A-F: TBD (2 pt - 1 pt each)	
	3b) TBD (1 pt)	
Reference to student	1) Ability to follow instructions; Aquatic Sampling Techniques Document p. 7	
material	2) Ability to follow instructions; ability to read a graph	
D	3) Ability to follow instructions; ability to calculate a simple equation	
Directions for printing	Print and laminate 3 copies for each Regional of	
and laminating	A_fish sampling_EF_LAMINATE (these are on one page and can be	
T 1 11	laminated as one) and A _fish sampling G_LAMINATE	
Equipment supplied by		
Discipline	N 1 2 1	
Direction for stop set-up	Make 2 piles on the table, each containing: one laminated fish A-E, one	
Directions for attendant	laminated fish A-F, one laminated graph A-G, and one 30 cm ruler.	
Directions for attendant	The students will measure the "fork length" of the fish, which is from the tip of	
	the snout (nose) to the "fork" of the tail (the middle; as opposed to the tips of the tail fins on the top or bottom). They are to make this measurement in	
	centimeters. If they ask for assistance, you can tell them that they are	
	supposed to measure from the tip of the nose to the fork of the tail (it says this	
	in the question), and you can tell them to measure in cm (round to the nearest	
	cm). When they are reading the graph, they should find the length of the fish	
	along the line on the graph, and then look at the y axis to determine the	
	corresponding weight (in grams).	
	Third set of materials is for back-up.	
	Third bet of materials is for ouck up.	

2018 Manitoba Envirothon (name of Region) Regional Field Test

Team #	
--------	--

STOP#

WATER AND AQUATIC ECOSYSTEMS This question requires materials provided at the stop

Do NOT change A - C

1) Rivers and streams are conduits for the movement of surface waters across landscapes. Because of the immense importance of water to humans, we frequently measure and quantify, and sometimes control, these movements. Complete the following statements with the most appropriate words. (1 pt - 0.5 pt each)

with the most	appropriate wo	rus. (1 pt - 0.5	pt cacif)	
				y variable with the highest discharges _ each year. (Hint: answer is a season.)
				re estimated by making frequent d
Rapids on the located at Sev	Saskatchewan	River just before Winnipeg R	ore it flows into	The upper dam is located at Grand to Lake Winnipeg. The lower dam is through the transition between
	ich of the possi ucting each dan			have been the primary purpose for t - 0.5 pt each)
Irrigat	ion Flood	protection	Electricity	generation
	Recreation	Municipal	drinking wate	er
Grand	Rapids:			
Seven	Sisters:			
riverir	e ecosystems a	nd beyond. Fo	r each of the fo	can also cause problems within their collowing, indicate whether the statemeter. (2 pts - 0.5 pt each)

- ent
 - Upstream fish migration is frequently prevented or reduced by T F dams.
 - T F Greenhouse gases are produced from flooded vegetation upstream of dams.

2018 Manitoba Envirothon (name of Region) Regional Field Test

- T F Dissolved oxygen concentrations are increased in the upstream water stored behind dams.
- T F Variation of flow rates downstream from dams usually is less extreme than before the dams were constructed.
- 3) As a province with a sea coast, Manitoba is downstream from much of Alberta, Saskatchewan, northwestern Ontario, and parts of the northern U.S.A (as depicted in map A-I). Water from multiple provinces and states ultimately flows into the ocean at Hudson Bay. Locate the Saskatchewan River drainage basin on map A-I and look at how the water flows across the landscape from Alberta toward Hudson Bay (a distance of approximately 2500 km!).

List the two (2) drainage basins that connect the Saskatchewan River watershed to Hudson Bay (i.e., what drainage basins would a drop of water flow through if it traveled from the Saskatchewan River watershed to Hudson Bay?). (1 pt -0.5 pt each)

Table required?	Yes
Supervisor required?	No
Local feature required?	
Description of local	
feature	
Hands on question?	This question requires materials provided at the stop
List of equipment,	3 copies of A_Rivers_H_LAMINATE.pdf
props, and/or samples	3 copies of A_Rivers_I_LAMINATE.pdf
Difficulty of question	Medium
Answer to question	1a) spring (0.5 pt)
	1b) velocity (or flow velocity or water velocity) (0.5 pt)
	2a) Grand Rapids: electricity generation (0.5 pt); Seven Sisters: electricity
	generation (0.5 pt)
	2b) T, T, F, T (2 pts - 0.5 pt each)
	3) Lake Winnipeg, Nelson River (order not important) (1 pt - 0.5 pt each)
Reference to student	1a) Aquatic Ecology Document, p 17
material	1b) Aquatic Ecology Document, p16
	2a) Aquatic Ecology Document, p 49-52
	2b) Basics of Stream Ecology, p 3
	3) Basics of Stream Ecology, p 1; Aquatic Ecology Document, p 14-15
Directions for printing	Print and laminate 2 copies for each Regional of
and laminating	A_Rivers_H_LAMINATE.pdf and A_Rivers_I_LAMINATE.pdf. Make sure
	A_Rivers_I is printed in high quality so rivers are clearly visible on map.
Equipment supplied by	
Discipline	
Direction for stop set-up	Laminated pages should be made available for use by teams.
Directions for attendant	

2018 Manitoba Envirothon (name of Region) Regional Field Test

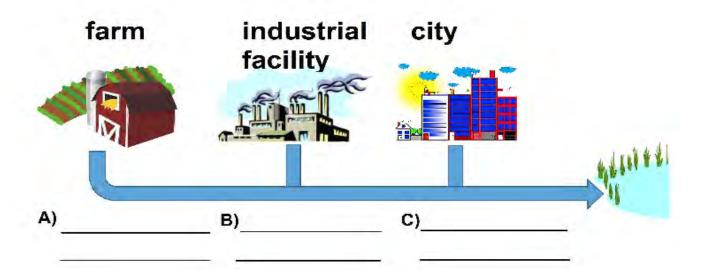
STOP#

WATER AND AQUATIC ECOSYSTEMS

Do NOT change
A - D

1) As rain falls from the sky it reaches the earth's surface across the landscape. Rain that is not absorbed into the ground runs across the surface, dissolving and picking up substances, before reaching a water body. Different types of landscapes contribute different substances or pollutants to surface waters. For each of the landscapes pictured below, name two (2) types of pollutants they may contribute to water. (3 pts - 0.5 pt each)

5



2) So what is being done about all of this pollution? Every level of government can play a role in protecting and improving the quality of our water. Municipalities work on the front line and can reduce their impact by installing water treatment plants that remove toxic substances. Provincial and federal governments can prevent toxic substances from ever entering our waterways by regulating harmful activities. Name one (1) Federal or Provincial Act that is responsible for regulating the pollution of our waterways. (1 pt)

3) As a homeowner, you would like to reduce your impact on our waterways by improving your efforts in protecting water quality. Briefly describe one (1) example of a change that you could make in your home to achieve this goal. (1 pt)

Table required?	No
Supervisor required?	No
Local feature required?	
Description of local	
feature	
Hands on question?	
List of equipment,	
props, and/or samples	
Difficulty of question	Easy
Answer to question	1a) Any 2 of the following: increased concentrations of nutrients, pesticides or suspended sediments. (1 pt) 1b) Any 2 of the following: increased concentrations of metals or toxic chemicals, the addition of suspended sediment, increased temperature, or lower dissolved oxygen in the water. (1 pt) 1c) Any 2 of the following: increased concentrations phosphorus, nitrogen, sediments, animal wastes (fecal coliform and pathogens), petroleum products, or road salts. (1 pt) 2) Any 1 of the following: The Canadian Environmental Protection Act (CEPA)/Government of Canada, The Water Protection Act/Manitoba Sustainable Development, The Environment Act/Manitoba Sustainable Development. (1 pt) 3) Any 1 of the following: recycle products that are not degradable such as glass, cans and motor oil; choose non-hazardous products; don't misuse the sewage system; don't use pesticides or other hazardous materials in your garden; or don't dump hazardous products into storm drains, or responses
Reference to student	deemed appropriate by the marker. (1 pt) 1) Aquatic Ecology, p 39
material	2) Aquatic Ecology, p 67; Water Policy and Legislation - Provincial and International, p 11-13 3) Aquatic Ecology, p 40-42, 67
Directions for printing	
and laminating	
Equipment supplied by	
Discipline	
Direction for stop set-up	
Directions for attendant	

2018 Manitoba Envirothon (name of Region) Regional Field Test

STOP#

WILDLIFE AND WILDLIFE MANAGEMENT

Do NOT change W - A

Team #

Many animals have special adaptations or behaviours that are unique to their species. Match the following adaptations to the appropriate species. (5 pts - 0.5 pt each)

7 - 21

- A) Feet are densely furred with stiff hairs on the hind feet
- B) Generally solitary and will cache food for future use
- C) Male feeds the female so she doesn't have to leave the nest during incubation period
- D) Fur has the best insulative properties of any mammal
- E) Population cycle impacts and is mirrored by the Canada Lynx
- F) Nests are vulnerable to predators and parents will defend nest if present
- G) Nests in deep cracks and crevices in rocks
- H) Black skin and clear, transparent fur
- J) Feet are furred for insulation and traction on ice
- K) Stays in flocks except when on breeding grounds

Snowshoe Hare:	1)	2)
Tundra Swan:	1)	2)
Polar Bear:	1)	2)
Snow Bunting:	1)	2)
Arctic Fox:	1)	2)

5

Table required?	No
Supervisor required?	No
Local feature required?	
Description of local	
feature	
Hands on question?	
List of equipment,	
props, and/or samples	
Difficulty of question	Easy
Answer to question	Snowshoe Hare: A, E (0.5 pt each)
	Tundra Swan: F, K (0.5 pt each)
	Polar Bear: H, J (0.5 pt each)
	Snow Bunting: C, G (0.5 pt each)
	Arctic Fox: B, D (0.5 pt each)
Reference to student	Mammals of MB, p 13, 15, 16; Birds of MB, p 12, 37
material	
Directions for printing	
and laminating	
Equipment supplied by	
Discipline	
Direction for stop set-up	
Directions for attendant	

2018 Manitoba Envirothon (name of Region) Regional Field Test

Team	#

STOP#

W-E ____

WILDLIFE AND WILDLI naterials provided at the stop	IFE MANAGEMENT This question requires	Do N chan W -
1) Play the call using the Mp3 pla	ayer labeled W-A. Identify this species by its call. (1 pt)	
W-A		5
2) Identify the species whose trace	eks are labeled W-B and W-C. (2 pts - 1 pt each)	
W-B		
W-C		
3) Identify the species whose fur s	swatches are labeled W-D and W-E. (2 pts -1 pt each)	

Table required?	Yes
Supervisor required?	Yes
Local feature required?	
Description of local	
feature	
Hands on question?	This question requires materials provided at the stop
List of equipment,	Mp3 Player (prerecorded call TBD) labeled W-A
props, and/or samples	2 Track Molds (TBD) labeled W-B, W-C
	2 Fur Swatches (TBD) labeled W-D, W-E
Difficulty of question	Medium
Answer to question	1) W-A: TBD (1 pt)
	2) W-B: TBD (1 pt); W-C: TBD (1 pt)
	3) W-D: TBD (1 pt); W-E: TBD (1 pt)
Reference to student	1) Wildlife Calls
material	2) Tracks and Scat Training Video
	3) Fur Identification Powerpoint, Fur identification Training Video
Directions for printing	
and laminating	
Equipment supplied by	
Discipline	
Direction for stop set-up	Place items on table
Directions for attendant	The tracks are fragile, make sure students leave them on the table so they are
	not damaged. Students can pick up the fur swatches and touch them.

2018 Manitoba Envirothon (name of Region) Regional Field Test

Team #	
--------	--

STOP#

<u>WILDLIFE AND WILDLIFE MANAGEMENT</u> This question requires materials provided at the stop

Do NOT change W - C

1) Collared lemmings are an important prey item in the subarctic. As part of a long term project looking at the effects of climate change on lemming dynamics, a group of researchers are studying the population of collared lemmings found in Wapusk National Park. As a research assistant, you are helping count the lemmings using the Quadrant Sampling Method.

5

Your goal is to determine the number of lemmings found within this $50m \times 50m$ plot. Within this plot there are three $1m \times 1m$ sample plots. Each tennis ball represents one collared lemming. Based on the three sample plots, estimate the number of lemmings in the $50m \times 50m$ plot using the quadrat sampling formula. (4.5 pts)

2) Name one other method of determining population size (0.5 pt)

Table required?	No
Supervisor required?	Yes
Local feature required?	
Description of local	
feature	
Hands on question?	This question requires materials provided at the stop
List of equipment,	3 - 1m x 1m squared off areas on the grass
props, and/or samples	8 tennis balls to represent lemmings (3 tennis ball distributed in one square,
	four tennis ball in the second and one tennis ball in the third)
	flagging tape
	pegs to park off area
	measuring tools to measure each
Difficulty of question	Difficult
Answer to question	1) Number of lemmings in each 1m x 1m: 3, 4 and 1 (1.5 pts - 0.5 pt each)
	Mean number of lemmings per plot = $(3+4+1)/3 = 2.67$ (1 pt)
	Correct formula: population = mean number of lemmings/m2 x total area (0.5
	pt)
	Correct substitution: population = $2.6/\text{m2} \times (50 \times 50) \times (0.5 \text{ pt})$
	Correct calculation: population = 2.6/m2 x 2500 = 6500 (1 pt)
	2) 1 of the following: complete census, transects, mark-recapture, mist net, or
	bal-chatri (0.5 pt)
Reference to student	Wildlife Document p 48-52
material	
Directions for printing	
and laminating	
Equipment supplied by	Tennis balls, pegs, flagging tape
Discipline	
Direction for stop set-up	Set out 3 1mx1m quadrats using pegs and flagging tape. Place 3 tennis balls in
	one quadrat, 1 tennis ball in the second, and 4 tennis balls in third.
Directions for attendant	Please make sure teams do not move the tennis balls while counting or
	working on the problem.

Do NOT

2018 Manitoba Envirothon (name of Region) Regional Field Test

STOP#

T

F

during colder periods.

WILDLIFE AND WILDLIFE MANAGEMENT

change W - D1) Define the three following terms. Include characteristics of each that differentiates it from the other terms. (3 pts - 1 pt each) HIBERNATION: 5 TORPOR: SEASONAL LETHARGY: 2) Indicate whether each statement is true (T) or false (F) by circling the correct answer. (2 pts -0.5 pt each) Τ F Homeotherms have the means for internal temperature control. T F Bears are true hibernators. T Chioneuphores are animals that hibernate under snow in the winter. F

Many marsupial species undergo daily torpor as a way to conserve energy

Table required?	No
Supervisor required?	No
Local feature required?	
Description of local	
feature	
Hands on question?	
List of equipment,	
props, and/or samples	
Difficulty of question	Medium
Answer to question	1) HIBERNATION is a state of inactivity and metabolic depression in animals characterized by lower body temperature, slower breathing, and lower metabolic rate. (0.5 pts) True hibernators reduce their body temperature to near that of the environment. (0.5 pts) TORPOR is when animals lower their body temperature and metabolism (0.5 pts) for a shorter period of time (less than 24 hours) in order to save energy. (0.5 pts) SEASONAL LETHARGY is defined as profound dormancy when animal remains at a body temperature only 2-5°C less than normal during the winter. (0.5 pts) Not all animals are able to lower their temperature and their heart rate as much as true hibernators. (0.5 pts) Other answers as appropriate 2) T, F, F, T (2 pts - 0.5 pt each)
Reference to student	1) Wildlife in Winter Document, p 1-3
material	2) Wildlife Document, p 10; Wildlife in Winter Document, p 1-3
Directions for printing	
and laminating	
Equipment supplied by	
Discipline	
Direction for stop set-up	
Directions for attendant	